Geodetic Engineers of the Philippines GEODETIC ENGINEERS OF THE PHILIPPINES REGIONAL DIVISION 2

42nd ANNUAL REGIONAL CONVENTION

26 February 2016, Club Royale Resort and Hotel, Malolos City

Theme: "Ensuring Competitiveness of Filipino Geodetic Engineers in the Global Practice through Effective Continuing Professional Development"

GE Basics on Geotagging and Databasing

Engr. James Dexter A. Grageda Geodetic Engineer - GIS/IT Specialist dexter@grageda.com 0919-2456667

GEP Membership

- What do I get from being a GEP Member?
 - Acquire / Awareness Knowledge & Skills
 - Technical
 - Management
 - Social / Emotional
 - Network / Camaraderie
 - "Value" Formation / Enhancement
 - Compliance to Government Regulations / Laws

CPD Bill SB 2581 Passes Third and Final Reading in the Senate

- Senate: Professionals have to study, train before licenses are renewed
 - http://guroako.net/index.php/2015/08/04/
 - (Accessed 12 August 2015)
 - Posted on <u>August 4, 2015</u> by <u>guroako</u> in <u>Featured</u>, <u>News</u>, <u>Politics</u>, <u>Regional News</u>
- MANILA, Philippines The Senate approved a bill requiring professionals to undergo further formal and informal learning programs before they can renew their licenses.
- Senate Bill 2581 or Continuing Professional Development (CPD) Act of 2015 was approved by the legislative chamber on third and final reading.

CPD Bill SB 2581 Passes Third and Final Reading in the Senate

- "CPD is the post-licensure practice of inculcating skills, knowledge and ethical values upon all professionals through various methods such as formal learning, informal learning, self-directed learning, on-line learning activities and accredited professional work experience," said Senator Antonio Trillanes IV in a sponsorship speech. Trillanes chairs the committee on civil service and government reorganization.
- The bill also requires government agencies and private firms to include formal and informal learning requirements in their human resource development plan. It is a response "to the standards in the national, regional and international labor markets" given the envisioned ASEAN economic community.
- CPD councils for monitoring of the post-licensure efforts to enhance the competence of professionals will be supervised by Professional Regulatory Boards under the proposed law.

PRC Resolution 774 of 2013



Republic of the Philippines Professional Regulation Commission Manila



RESOLUTION No. 2013-774 Series of 2013

REVISED GUIDELINES ON THE CONTINUING PROFESSIONAL DEVELOPMENT (CPD) PROGRAM FOR ALL REGISTERED AND LICENSED PROFESSIONALS

CPU Points Matric

Program / Activity	Program / Activity	Program / Activity	Credit	Units	Supporting Document
Seminars / Workshops	Participant			1CU per Hr	Certificate of Attendance with Number of Hours, Seminar Program and List of Participants
Seminars / Workshops	Resource Speacker		,	5CU per Hr	Photocopy of Certificate, Copy of Papers and Program Invitations
Seminars / Workshops	Panelist / Reactor		;	3CU per Hr	Certificate from Sponsoring Organization copy of Program
Seminars / Workshops	Facilitator / Moderator			2CU per Hr	Certificate from Sponsoring Organization copy of Program
Post Graduate / Specialty Training	Master's Degree			CU per Academic 1Unit	University Certification, Diploma and Transcript of Records
Post Graduate / Specialty Training	Master's Degree		20	CU Addtl Upon Completion of Degree	Diploma and Transcript of Records
Post Graduate / Specialty Training	Doctoral Degree			CU per Academic 2Unit	University Certification, Diploma and Transcript of Records
Post Graduate / Specialty Training	Doctoral Degree			CU Addtl Upon Completion of Degree	Diploma and Transcript of Records
Post Graduate / Specialty Training	Residency / Extership / Specialty / Sub-Specialty Program		10	OCU per Year	Hospital Certification, Certificate of Completion
Post Graduate / Specialty Training	Fellowship			5Cu per Year	Certification from the Granting Institution and/or Certificate of Felloship

Self-Directed and/or Lifelong Learning				
			CU per Complete	
Self-Directed and/or Lifelong Learning	Training Module		10Set of Module	Copy of Module and Evaluation
	Technical Paper /		CU /	
	Professional Journal		Professional /	
Self-Directed and/or Lifelong Learning	Article		5Technical Article	Copy of Published Article and Evaluation
	Research / Innovative			
	Programs / Creative			
Self-Directed and/or Lifelong Learning	Projects		10CU	Published Technical Report / Paper
Self-Directed and/or Lifelong Learning	Book / Monograph	Single Author	20CU per 1-3 Pp	Published Book with Proof of Copyright
Self-Directed and/or Lifelong Learning	Book / Monograph	Single Author	30CU per 4-6 Pp	Published Book with Proof of Copyright
Self-Directed and/or Lifelong Learning	Book / Monograph	Single Author	40CU per 7+ Pp	Published Book with Proof of Copyright
Self-Directed and/or Lifelong Learning	Book / Monograph	2 Authors	10CU per 1-3 Pp	Published Book with Proof of Copyright
Self-Directed and/or Lifelong Learning	Book / Monograph	2 Authors	20CU per 4-6 Pp	Published Book with Proof of Copyright
Self-Directed and/or Lifelong Learning	Book / Monograph	2 Authors	30CU per 7+ Pp	Published Book with Proof of Copyright
		3 or More		
Self-Directed and/or Lifelong Learning	Book / Monograph	Authors	5CU per 1-3 Pp	Published Book with Proof of Copyright
	L	3 or More		L
Self-Directed and/or Lifelong Learning	Book / Monograph	Authors 3 or More	10CU per 4-6 Pp	Published Book with Proof of Copyright
Self-Directed and/or Lifelong Learning	Book / Monograph	Authors	20CU per 7+ Pp	Published Book with Proof of Copyright
Self-Directed and/or Lifelong Learning	Book / Monograph	Editor	0.5CU of Authors	Published Book with Proof of Authorship
Self-Directed and/or Lifelong Learning	Article	Single Author	4CU per 1-3 Pp	Proof of Publication of Article
Self-Directed and/or Lifelong Learning	Article	Single Author	6CU per 4-6 Pp	Proof of Publication of Article
Self-Directed and/or Lifelong Learning	Article	Single Author	8CU per 7+ Pp	Proof of Publication of Article
Self-Directed and/or Lifelong Learning	Article	2 Authors	3CU per 1-3 Pp	Proof of Publication of Article
Self-Directed and/or Lifelong Learning	Article	2 Authors	4CU per 4-6 Pp	Proof of Publication of Article
Self-Directed and/or Lifelong Learning	Article	2 Authors	6CU per 7+ Pp	Proof of Publication of Article
	A (1)	3 or More	2011 4 0 5	D ((D) (A)
Self-Directed and/or Lifelong Learning	Article	Authors 3 or More	2CU per 1-3 Pp	Proof of Publication of Article
Self-Directed and/or Lifelong Learning	Article	3 or More Authors	3CU per 4-6 Pp	Proof of Publication of Article
Con-Directed and/or Eliciony Learning	ri lioic	3 or More	300 pci 4-0 r p	TOOL OLD UDITION OF ALLICIE
Self-Directed and/or Lifelong Learning	Article	Authors	4CU per 7+ Pp	Proof of Publication of Article

Professiona Journal Editor		5	CU per issue	Copy of Published Journal
Peer Reviewer		2	CU per Article	Copy of Published Article / Book
Inventions	F		•	Certificate Copy of Patent Certificate
Short-Term Post Graduate / In- Service Training				Certificate of Training & Training Description
Study Tours / Visits			•	Certificate from Sponsoring Organization
Professional Chair	F		•	Certification of Grant or Appointment Paper
Such Other Activities to Recommended by the Council and Approved by the Commission Officer		15		Certification from the APO Board Secretary

PRC-CPD (45 units) and the ASEAN Engineer Registry (150 units)

- Seminar / Workshops
- Post Graduate / Specialty Training
- Self-Directed and/or Lifelong Learning
- Professional Journal Editor
- Peer Reviewer
- Inventions
- Short-Term Post Graduate / In-Service Training
- Study Tours / Visits
- Professional Chair
- Such Other Activities to Recommended by the Council and Approved by the Commission

CPD REQUIREMENTS FOR GE

REGIONAL	AREA ASSEMBLY		REQD CPD UNITS PER 3 YRS
30	10	5	45

CHAPTER



Geodetic Engineers' Pledge

- I shall do my best for the advancement of the knowledge and practice of Geodetic Engineering.
- Acknowledge my responsibilities and obligations that accompany my rights and privileges
- I shall participate actively in all endeavors enhance technical competence...
- I shall be abided by the rule of the ... in safeguarding... the interest of members...

Training Topics

- Geographic Information Systems (GIS)
 - Introduction to GIS
 - Advance GIS / GIS for Managers
- Global Position Systems (GPS)
 - Introduction to GPS
 - Advance GPS
- Remote Sensing (RS) LIDAR / SAR / Multi Sensors
 - Introduction to RS
 - Advance RS

- Database Management Systems (DBMS)
 - Introduction to DBMS
 - Advance DBMS
- Content Management Systems (CMS)
 - Introduction to CMS
 - Advance CMS
- Unmanned Aerial Vehicle (UAV)
 - Acquisition and Processing
 - Application Development
 - Parts, Repair and Maintenance

What is Geotagging?

 Geotagging - is the process of adding geographical identification metadata to various media such as a geotagged photograph or video, websites, SMS messages, QR Codes[1] or RSS feeds and is a form of geospatial metadata. This data usually consists of latitude and longitude coordinates, though they can also include altitude, bearing, distance, accuracy data, and place names.

https://en.wikipedia.org/wiki/Geotagging



Survey => Points, Lines and Polygons with Coordinates

- NAMRIA GCPs
- BLLMS
- MLIM
- BBIM
- Cadastral Maps

Monumenting / Geotagging



Database

CADASTRAL SURVEY - Category "B"

Designation:

Page: 246

GeoIDEx Surveying and

Mapping Systems

SURVEYED / DESCRIBED BY:

DATE ESTABLISHED:

Sunday, 03 August 2014

DEPARTMENT OF ENVIRONMENT AND NATURAL RESOURCES - REGION

BLLM-100

THE POINT IS MEASURED AND PERMANENTLY MARKED IN 2014

CADASTRAL SURVEY NO: POLITICAL BOUNDARY SURVEY NO:

CAD-225 PB-03-000045

GEOGRAPHIC GEOGRAPHIC COORDINATES (PRS 92)

COORDINATES (WGS 84) Φ = 15.22194556, λ = 120.93101400

 $\Phi = .\lambda =$

GRID COORDINATES ELEVATION in Meter 0

(PTM) in Meter Elipz Ht WGS84 = 56.145

N = 1706822.866, E Elipz Ht PRS92 = 0 = 492272.848

CONTROL POINT

Bureau of Lands Location Monument (BLLM)

ISLAND: Luzon CITY / MUNICIPALITY: Gapan City

PROVINCE: Nueva Ecija BARANGAY:

DESCRIPTION:

Mark is the head of a 3" copper nail embedded and centered on a 25X25cm (top) by 35X35cm(base) by 120cm(height) standard concrete square base frustum, set on the ground with protruding 20 cm on the surface with inscriptions..."GAPAN CITY NEJ BLLM NO.100 CAD 225 **DENR III 2014".**

ACCESS:

The monument is located along the barangay road beside a residential house and is approximately 60 meters away after the Marelo Elementary School.

SURVEYED / DESCRIBED BY:

DATE ESTABLISHED:

Sunday, 03 August 2014

05:49

GeoIDEx Surveying and Mapping Systems PHOTO / SKETCH

PICTURES:









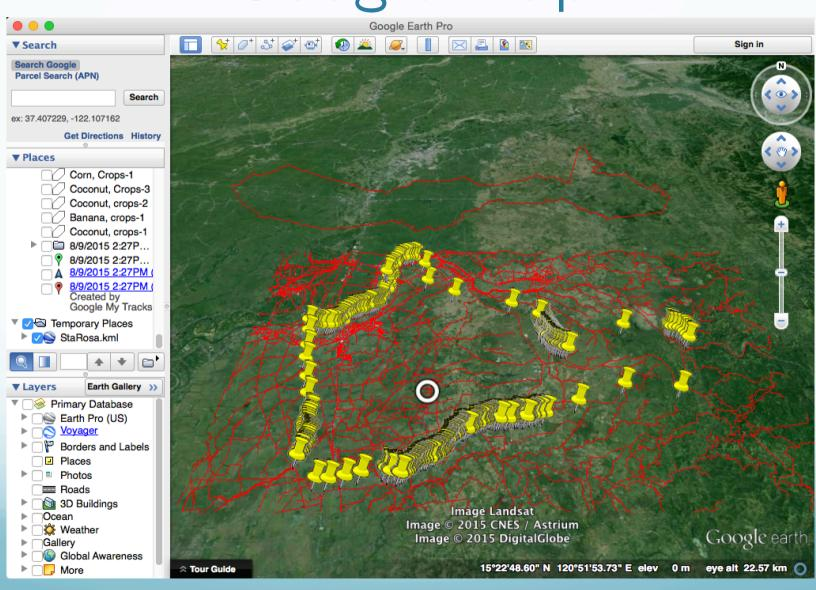


Caveat: This site and data herewith are for demonstration purposes

Updates and Official/Actual Data can be acquired through DENR R3 LMS Office or call to inquire at (045) 455-3402.

Monument Description Book (MDB) link


Cadastral Data overlay Google Map



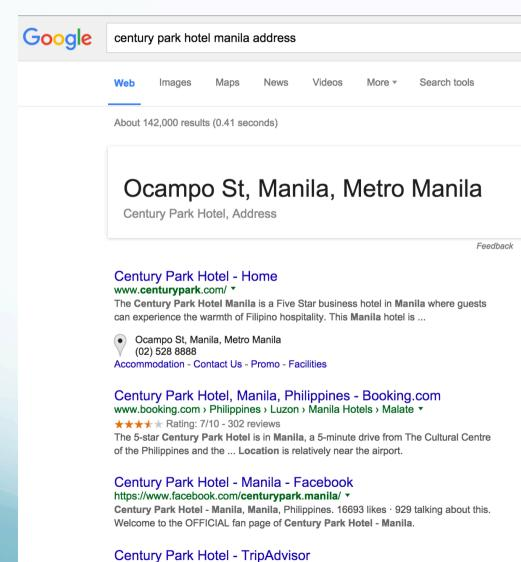
Geotagging → GIS

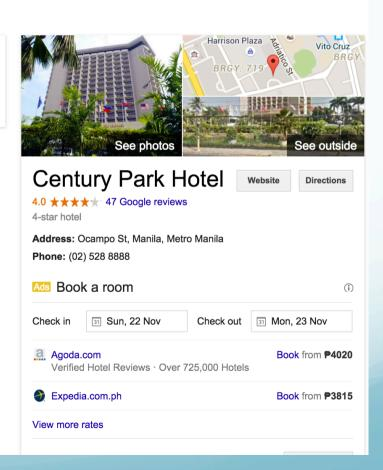
GIS Components

- Software
- Data
- Methods / Processes
- People / Organization
- Hardware

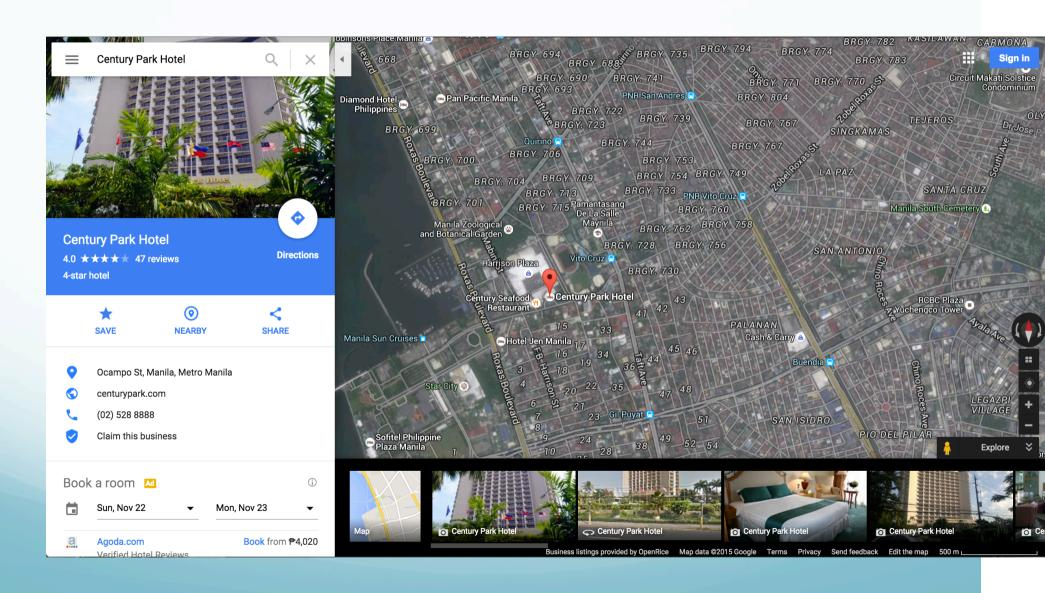


Is this it GIS?





Or this?



Or you prefer this?

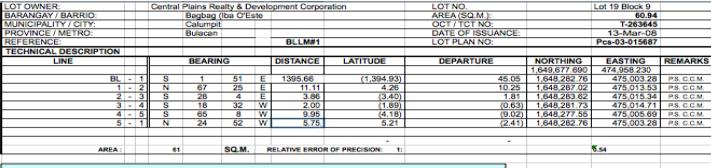


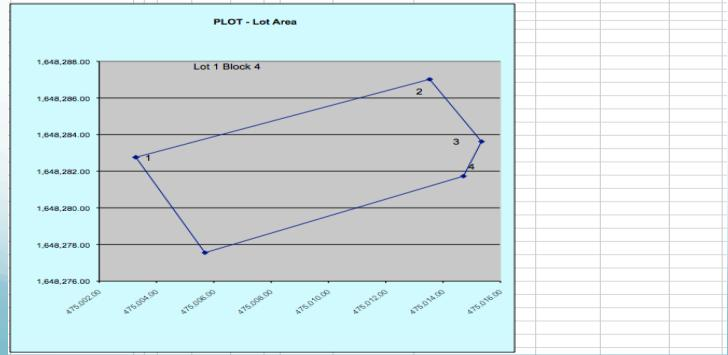
GIS

- Before GIS
- Gather/Collect Data ...
- Create Database
 - Databasing Basics....
 - Technical Descriptions to Spreadsheet Files to Database
 - Survey Plans to CAD File or Scanned Images to Georeferenced Images to Database
 - Titles / Lotdata Computation Sheets to Scanned Images to Database

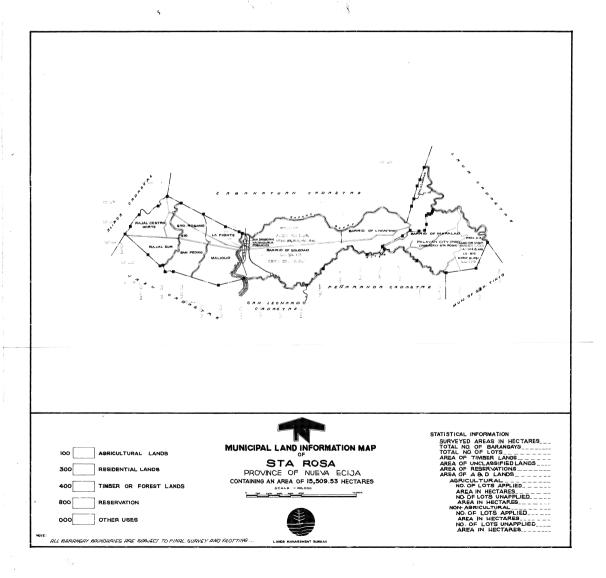
Enhancing the Method: Spreadsheets and Maps

Simple, functional and most of all practical...





DENR REGION 3 DATA – MUNICIPAL LAND INFORMATION MAP




DENR REGION 3 DATA – CONTROL POINT COORDINATE LISTING

Contract of the contract of th		,		-		-	-
BUM # 1	· 20000 · 07	1 20000		1	,	30 2	19
135 M3	15-25-35.31				,		1
2	·197 to. 789			1-8.4	3. t	4.29	+3
	15-25-26.8			1	1		
/ 3	19603.954			1	1		1
4	19874.985				•		
J.	1 2/093.89					N-	
6	1 21278.24	17678	.76		1	4	-
7	1 2/202.34	6. 1556	8.203	ax I	1.4		
8	12/425.098	1/200	3.964		1		
9	. 22819.23	1.14942	,25	66	,		
10	· 22978.73	14741	1.14 1	3/1	,		- 4
+ //	1 225 91.73	5 1323	3./38		1	19. 34	
12	1 22821.978				1		
13	1 22830,35				,		
14	1 73978.04				1.	14	
N	12/8/8.02	1095.	39 1		1		
16	121744.08	11174	30 1		1		
	20375.43				1987/10	letroz	0/
19	1 20269,00	111597	07 1	1111111	104.10	175-88	anso
	1 2/077.74		-	1000	-	1	
20	120888. 49				1,		
2/	19741.64						
	19811.55				,	-4	
23	18503.96	14867	.25.	1	,	4-1-5	
24	60	· N/ 36					
25	. 180.70.89						
	.18/64.09				,		100
	17488.62				,		/ 3
	CAD -269	777 77. 27.		I Sta	Rain	Dur	Ca
4: 122.722	: acyaty DATE:					No.	
A April Carrier	ATE:	25	-macked	15 Y: C	greg	7 Z	
	0.4	ere i				7. 483	
COMP	TO SELECT OF SELECTION OF SELEC	A STATE OF THE STA	A SURVEY OF STREET	Service Service		罗 加加	

	1811 29, Penaranda Cad	PLANE/GRID COOL	RDINATES		. 0
REPERENCE	NORTHINGS /	EASTINGS/	REFERENCE POINT	NONTHINGS/	EASTING LONGITU
-0.8T	ATITUDE		-		10242.32
BHM270.	The state of the s	40179.24	MBM 12 = .	1794619 C	10
	20526.54	39201.38	/ MBM 1	25099.75	13231.51
	1611 -1 1/2	300 54 09	MBM-2	24414.83	14382.37
7.3		241.51 22	/MBM3	23292.00	16480.73
7#	19290.16	28/ 6.22		22181.71	18993,13
75	19673.72	36767.84	/мвм4		19621,45
76	19581.98	36582.60	MBM 5	21643,03	19926 02
	18733.98	37460.13	/ MBM 6	21553,68	34903 96
78	18467,22	37119.77	MBM 7	21431.05	34261,5%
79	18768.93	2697/-3/	MBM 8 = BBH		32229 08
10	186961136	27105.49	1	1982180	37773
81	17 407.41	126037.19	MBM 10	17138.07	19864.95
82	17520.77	7 1 780.92	MBM 11 MBM 12	17985.88	16032.70
BBM#/	20814.91	20569.20	MBM 13	18348.(8	13340.33
	19458.88	20344.06	MBM 14	18885.72	12991, 23
3	19465.52	20/28:2	мвн 14 мвн 15	19755, 23	12016,40
4	19429.28	19683.96	MBM 16	2.0817.45	12019.47
	20826.65	20218.15	HBM 17	21923,66	10559.18
6	20825: 73 43	19823,35	MBM 18	22158,63	9728.13
	20176.24	16716.80	MBM 19	24037,17.	35257.52
- 8	20771.93	165	MBM 20	24843,34	35452 37
10	21885.09	141	MBM 24	25902.67	35709.85
11	23 631.63	138	HBM 22	26598.91	35878.50
12	21461.73	20676.64	MBM 23	27807.72	36171.60
13	22142.75	N	ивм 24	22329.10	39504.04
14	1	28 895.10	MBM 25	22193.09	38669.08
15	17686.41	22/05.79	MBM 26	22128.72	
10	2/43/.05	134261.52	/ MBM 27	20726.10	41996.03
17	19821:80.1	36229.98	_ MBM 28	18729.11	41033.60
11BM 33	18200.62	12982.33	M8M 29	18142.23	38206.27
мвм 34	18768.11	12712.20	MB M 30	16966.53	19741.29
MBM 35	18723. 86	12581.57	MB41 31	16780.10	17686.40
MBM 36	19687.12	11380.89	MBH 32	18:47.28	13722.50
The same and described the same of the same of	ad-269	LOCATION: STa. K	Pora N Ecija	ZONE:	
	1 1/1/2	DATE: J-J- U	G CHECKED BY:	DATE :	the sec Man
WHENO.	- Anna Carlot	1BN #21 C	carlinates)	as taken 1	low //
	Note: N	Lot # 24	1 0 =	0 :010 0	ta. Rosa, N.

DENR REGION 3 DATA – CADASTRAL MAPS AND



Spreadsheet -> GIS

Tools to use

- Use Free Open Source Software (FOSS)
 - CAD LibreCAD
 - qGIS
 - CMS Joomla

OpenStreetMap

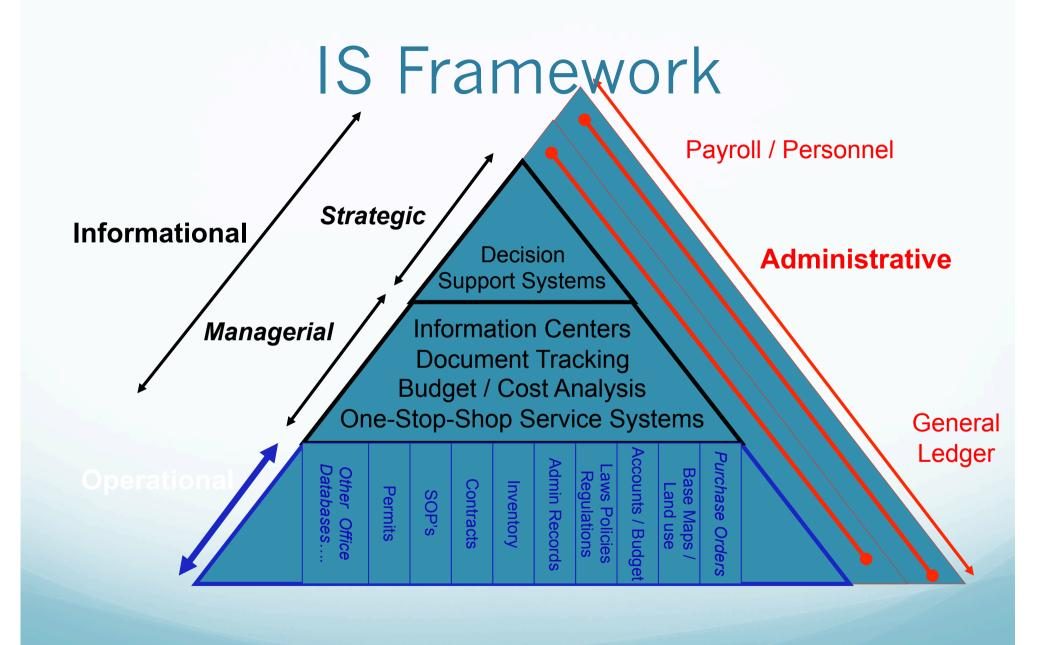
Google Maps

Sample

GIS is successful

- when it is used as a decision-making tool within the community/ organization, and
- when it serves as a linking
 mechanism between different groups
 and / or levels of government in the
 community.

32



Membership Database

- For CPD Points
 - Matrix of CPD units
- For organizational matters
- For Renewal of License
- For membership benefits

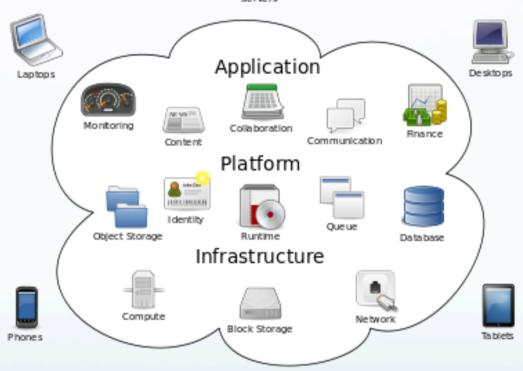
GEP Member Benefit

- Database
 - NAMRIA GCPs
 - BLLMS
 - MLIM
 - BBIM
 - Etc.
 - http://cadastre.geoidex.com

The first steps?

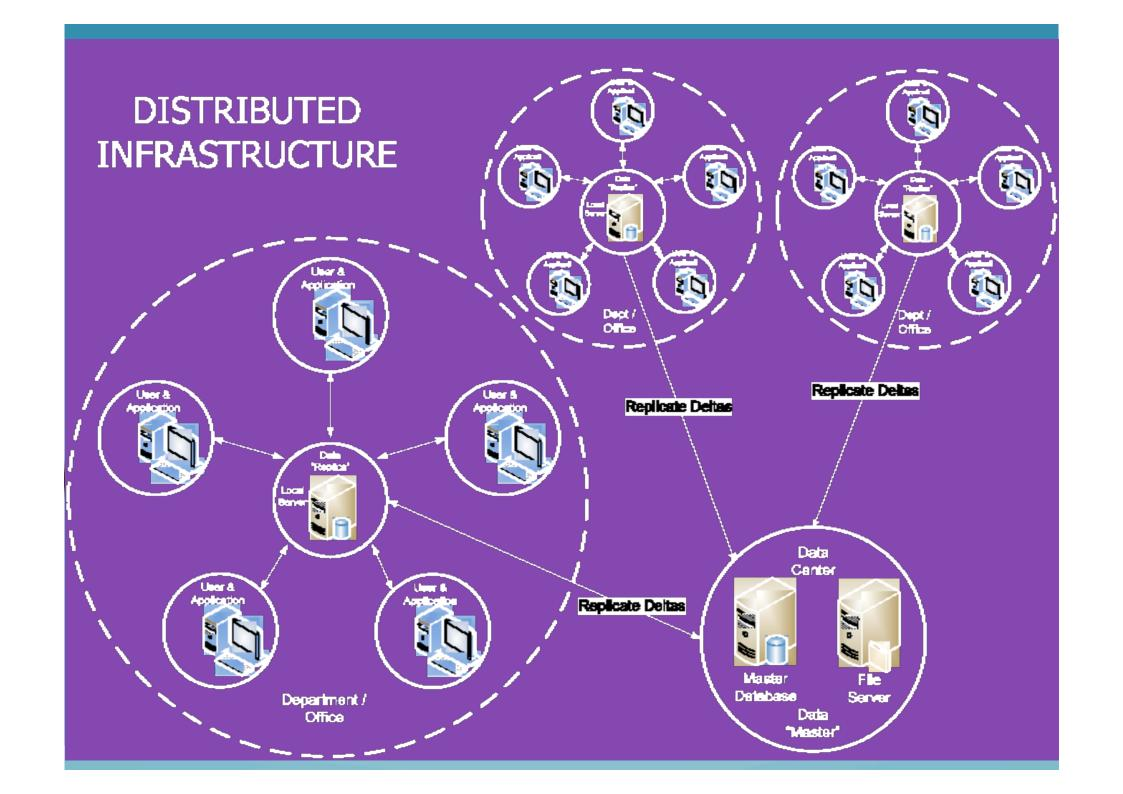
- Regional Website
 - Domain name http://gepr3.org
 - Website Hosting examples
 - http://inmotionhosting.com
 - http://godaddy.com
 - Web Search "Top 10 Hosting Providers"
- Purpose:
 - Announcements / events
 - Cadastral Databases

Hardware & Software



Cloud Computing

Cloud computing logical diagram



Member of Good Standing

- Access to database
- Trainings

What else can we provide?

Thank You and At your Service!

- Engr. James Dexter A. Grageda
- Mobile Number 0919-2456667
- Email: dexter@grageda.com